





### 13th Annual BC-MEND ML/ARD Workshop

Vancouver, BC November 29th & 30th, 2006

# Update of MEND and **NOAMI Programs**

Gilles Tremblay and Charlene Hogan **MEND** and **NOAMI** Secretariats









# Presentation Highlights

 Mine Environment Neutral Drainage (MEND)



National
 Orphaned/Abandoned
 Mines Initiative
 (NOAMI)









# Mine Environment Neutral Drainage (MEND) Program

- 1989 2006
- Volunteer participation
- 17 years ~\$20 M
- Research and technology












# MEND Highlights

- Toolbox of methods to reduce environmental impacts of mining
  - Prevention best strategy
- Over 200 technical documents available
- 3 CD's with over 160 reports
- > 30 workshops completed
- Video
- MEND Manual
  - Six volume set










# MEND Supported Technologies

- Prediction techniques
- Water covers for unoxidized and partially oxidized wastes
- Dry covers using soils/tailings, organic materials and geomembranes
- Mine waste management options for tailings, waste rock and treatment sludges
- Active and passive treatment
- Cold climate issues (permafrost)











### Man-made Impoundments – Water covers













### **Engineered Dry Covers**





Canada



























# MEND Projects - Completed

**Update on Cold Temperature Effects on Geochemical Weathering (MEND 1.61.6)** 

**Underground Paste Backfill (MEND 10.2)** 

# **MEND Technology Transfer Workshops to Community Groups**

- Ontario Mining Action Network
- Sault Ste Marie, September 2006

### Case Studies in BC (MEND 9.1)

- 9.1a Johnny Mountain Mine
- 9.1b Sulphurets Mine
- 9.1c Snip Mine







# MEND Maritimes Workshop

- Challenges in Acidic Drainage: Case Studies on Mitigation Technologies and Current Research
- May 23 to 25, 2006 / Halifax, NS
- Proceedings available on CD-ROM





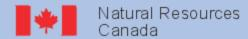


Proceedings of the MEND Maritimes Workshop
MEND Report W.018



Challenges in Acidic Drainage: Case Studies on Mitigation Technologies and Current Research

Release Date









# Ongoing MEND Projects

**Prediction Manual** - Update of the Draft "BC Prediction Manual" to be published as national document (NRCan)

Macro-Scale Cover Design and Performance Monitoring i.e. watershed (O'Kane)

- Watershed Scale Monitoring Methods
- Tracking Cover Evolution with Time

Literature Review on Impacts of Molybdenum and Selenium on Terrestrial Environment (EcoMetrix)











# Ongoing MEND Projects

#### **Northern Soil Covers (SRK)**

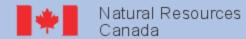
Study on cold region phenomena that could impact on the performance of soil covers

#### PJV – Encapsulation (EcoMetrix)

 Laboratory study on encapsulating acid-generating tailings between two acid-consuming tailings

#### **Membrane Separation Technology (CANMET)**

 Literature review on the feasibility of the application of different membrane separation processes for the mitigation of ARD










# Treatment Plant Survey

- Most sites employ some form of chemical treatment to address acidic drainage issues
- Currently there is no single, comprehensive database containing treatment and sludge management information for mine sites in Canada or worldwide
- MEND survey to address
  - Treatment processes, reagent/flocculant usage, solid/liquid separation
  - Sludge management practices, sludge production and metal leaching/monitoring data
  - Costing











# Technology Transfer

- The MEND Monitor
- **Presentations**
- Workshops
- **MEND** Reports
- Global Alliance
- 7<sup>th</sup> International Conference on Acid Rock Drainage, St-Louis, MO
- **MEND** Website at: mend.nrcan.gc.ca















### **Global Alliance**



### Acid Drainage Technology Initiative








Water Research Commission











### National Orphaned/Abandoned Mines Initiative (NOAMI)







**Sullivan Site**Abitibi-Témiscamingue, PQ









### **NOAMI**

- Multistakeholder partnership
- Five task groups overseeing prioritized projects:
  - Information Gathering (for Inventory)
  - Community Involvement
  - Barriers to Legislative Collaboration
  - Funding Approaches
  - Jurisdictional Legislative Review







## National Inventory



#### Welcome

Orphaned or abandoned mines are those mines for which the owner cannot be found or for which the owner is financially unable or unwilling to carry out clean-up. They pose environmental, health, safety and economic problems to communities, the mining industry and governments in many countries, including Canada.

Abandoned mines exist within all mining jurisdictions in Canada. These sites, however, are not well documented with respect to either their numbers or their associated physical/health/environmental impacts and liabilities. Further research and compilation of information on abandoned mines is necessary to enable sound decision-making, cost-efficient planning and sustainable rehabilitation. Such information is also necessary to ensure transparency of decision-making and access to information by governments, civil society, industry and other stakeholders.

@ National Orphaned/Abandoned Mines Initiative (NOAMI) 2004

**Home Page** 







### **Definitions**

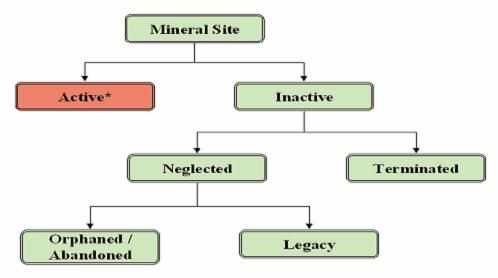
#### **Definitions**

National Definitions

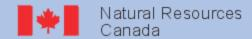
Provincial/Territorial Definitions

#### National Definitions

The suggested NOAMI database definitions presented below are designed to accommodate as many of the definitions used by the Canadian jurisdictions as possible or at least avoid any direct conflict. An attempt to avoid terms already in use in these jurisdictions and yet provide terms that may be directly correlated has been made. The inclusion of all mineral sites that are not active and not just those considered orphaned/abandoned allows all jurisdictions to place their mineral sites within the definitions without drawing any unwarranted conclusions about the site ownership.



\*Note: The Interactive Maps and Search the Database sections of this website do not include Active Mineral Sites.







### Links

#### Links

#### Information Sources

#### Alberta

#### Alberta Mineral Deposits and Occurrences Database (AMDO)

The database can be purchased from the Alberta Geological Survey and contains only metal and industrial mineral showings and prospects.

http://www.ags.gov.ab.ca/MDA/AGS-1.HTML

#### Coal Mine Atlas

The Alberta Energy and Utilities Board (EUB) maintains a Coal Mine Atlas which contains the operating and abandoned coal mines in Alberta. The Atlas provides access to a listing of all coal mines by operator, location, mine number, type of mine and mining method. Each entry in these listings is linked to the appropriate PDF map.

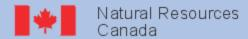
http://www.eub.gov.ab.ca/BBS/products/publications/statseries/st45-index.htm

#### **British Columbia**

#### Historic Mine Sites Database (HMSDB)

The Historic Mine Sites Database (HMSDB) contains approximately 1887 sites at which some production occurred and no current mine permit is present. The database was built using Microsoft Access as the platform and was designed to incorporate geological, geochemical, geotechnical and administrative information for each site.

http://www.em.gov.bc.ca/Mining/Geolsurv/Publications/OpenFiles/OF2003-03/toc.htm







### **Interactive Maps**







#### **Interactive Maps**



As part of an ongoing collaborative effort with provinces and territories, NOAMI has begun to develop an interactive map displaying the abandoned/orphaned mine sites across Canada. In this first phase, the map identifies the locations of these mine sites in British Columbia, Manitoba, Ontario, Northwest Territories and Yukon courtesy of data sets provided by these provinces. The map also includes satellite imagery and details displaying infrastructure at the regional and national level.

Efforts for the next phase of the interactive map are to follow.

#### Enhanced Mapping Interface

To access the enhanced mapping interface, you will have to first download and install the MapQuide Viewer Pluq-in. This version includes increased functionality such as the ability to copy the map into other application, customizable print options and helpful information bubbles for various features on the map.

#### Basic Mapping Interface

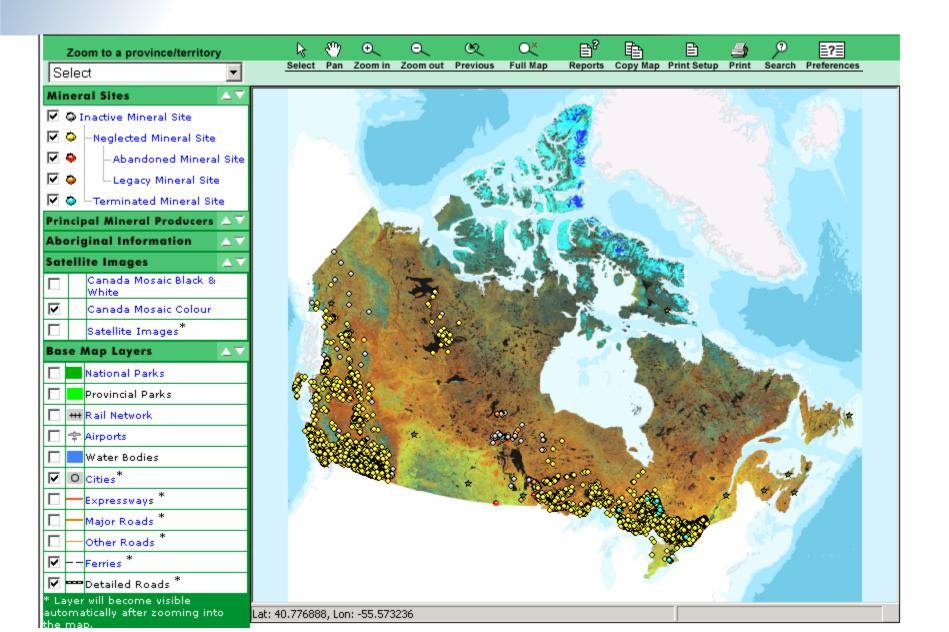
The basic mapping interface does not require you to download a plug-in. The basic mapping interface includes the same information as in the enhanced version without the features stated above.

@ National Orphaned/Abandoned Mines Initiative (NOAMI) 2004











# National Inventory -

Next phase: Integrate datasets for other provinces and territories to produce a nation-wide inventory with a national definition









# NOAMI Projects - Completed

**Rehabilitating Abandoned Mines in Canada: A Toolkit of Funding Options** 

Report describes five funding options available and provides pros and cons for each and provides eight case studies for illustrative purposes



**Mines Ministers Tour Brewery Creek, YT** 



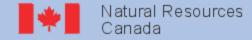






# Best Practices Workshop

- A Workshop to Explore Best Practices on the management of orphaned and abandoned mines
- Winnipeg, MB on October 26-27
- Themes included:
  - Setting priorities (site & risk assessment)
  - Public engagement & capacity building
  - Partnership approaches (funding options, regulatory structure)
  - Applying best practices Case study to bring it all together
- CD of proceedings to be produced









### Provincial Initiatives

Some provinces have programs for abandoned mines

#### Québec

- \$20 million (1987-2002)
- \$7.5 million (2006)

#### Ontario

- \$78 million (1991-1994, 1999-2007)
- \$60 million (2006-2012)

#### Manitoba

- \$2 million (~2002 2006)
- \$70 million (2006)

#### BC

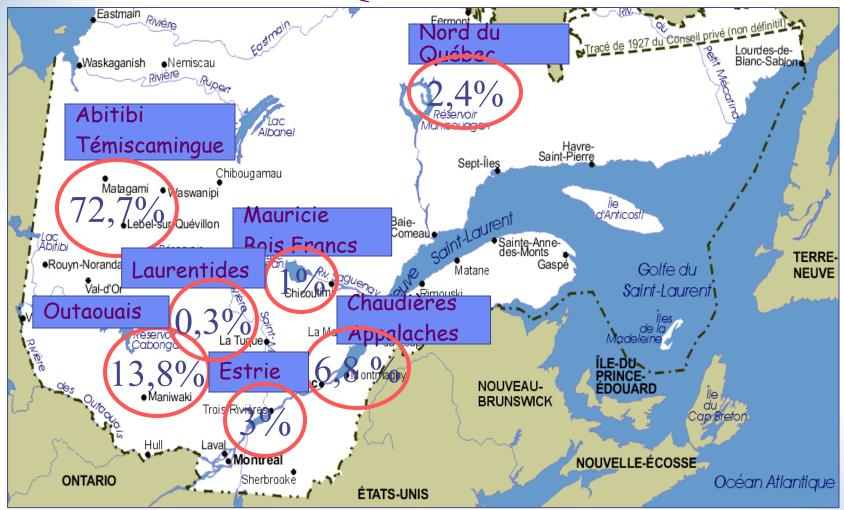
- \$180 million (since 2001) for contaminated sites
- Companies completing rehabilitation on historical or acquired properties

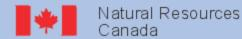






# Province of Québec - Sites







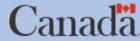


# Ontario's Rehabilitation Program

- To date, > \$60 million spent on 75 priority, mainly Crown-held, abandoned sites
- Includes > \$38 million on the Kam Kotia Mine (KKM) site, near Timmins.
  - Next phase \$12.3 million, completed by 2007/08
  - Estimate of \$58 million to fully rehabilitate










### General Conclusion

"The success of the mining industry of the twenty-first century begins with its relationship with the public"

National Mining Association, 1998







Mine Environment Neutral Drainage (MEND) mend.nrcan.gc.ca

National Orphaned/ Abandoned Mines Initiative (NOAMI) www.abandoned-mines.org



